

### Agenda

- 1. Welcome
- 2. Chair of the Committee / Approve Meeting Minutes (March 8<sup>th</sup>)
- 3. Project Update
- 4. Review the Background Report
- 5. Mapping Exercise

### Administrative

- Chair of the Citizens Committee
  - Mel Kotyk
  - Liaison for Members, point person for the RDOS staff and the Area Director
  - EcoPlan to provide administrative support, facilitate and listen to Committee Members
- Previous Meeting Minutes Approval


### Project Update

#### We are Here WHERE ARE WHERE DO WE HOW DO WE WE NOW? WANT TO GO? **GET THERE?** 2 PHASE Sep - Feb 2022 · PHASE Background Mapping Technical Draft OCP Draft Formal Final Vision and OCP Research Background Referrals. OCP Report Framework Review Mar - Aug 2021 · Dec - Feb 2021 · and Adoption

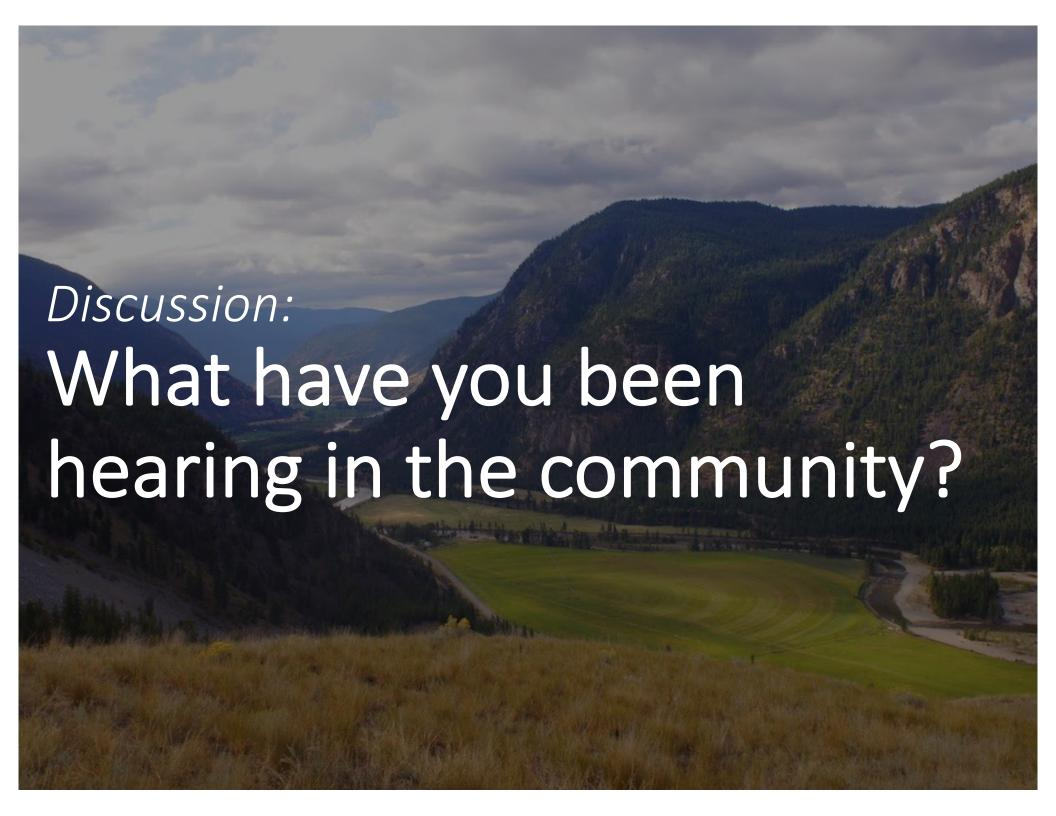
### Phase 1 – Work Completed

- Engagement Program Outline
- Community Profile / Background Report
- Citizens Committee Set-up and Start
- Public Project Launch

### Resident Engagement – Start Up



- Regional Connections (online)
  - Information
  - Questions
  - Mapping
  - Video "What is an OCP?"
- CivicReady/Social Media Posts
- Post Card Mail Out Direct to Residents
- Project Email List
- Survey launch (online/paper)



### Looking Ahead — Phase 2

# Objective: Understanding each community, identify key issues, vision and goals

- Survey Summary
- Community Boards with QR Code
- Findings Information Mail Out to Residents
- Community Open House
- What We Heard Report
- Citizens Committee Meeting

# Stakeholders – Who are we missing?

Town of Keremeos Council CAO

School District Board (#53)

Keremeos Irrigation District

**Hedley Improvement District** 

Similkameen Improvement District

Interior Health Authority

Ministry of Transportation and Infrastructure

Agricultural Land Commission

Ministry of Agriculture

Ministry of Municipal Affairs & Housing

Integrated Land Management Bureau

Wildfire Management Branch

Keremeos Volunteer Fire Department

Fortis Gas/Fortis BC

Ministry of Forests, Lands, Natural Resource Operations and Rural Development

**Integrated Resource Operations Division** 

Resource Stewardship (Fish, Wildlife and Habitat Mgt

Forest Tenures Branch and Land Tenures Branch

BC Wildfire Service (Kamloops Branch)

Ministry of Energy, Mines and Petroleum Resources

Ministry of Env / BC Parks

Parks Canada

South Okanagan Similkameen Conservation Program

Cooperative Growers Association

BC Cattlemen's Association

Lower Similkameen Community Services Society

Hedley Tourist Information Centre/Museum

\*NOTE: USIB and LSIB are consulted as neighbouring governments, not as stakeholders.

## Upcoming Open House – Ideas?



# Community Profile -Background Report Key Findings

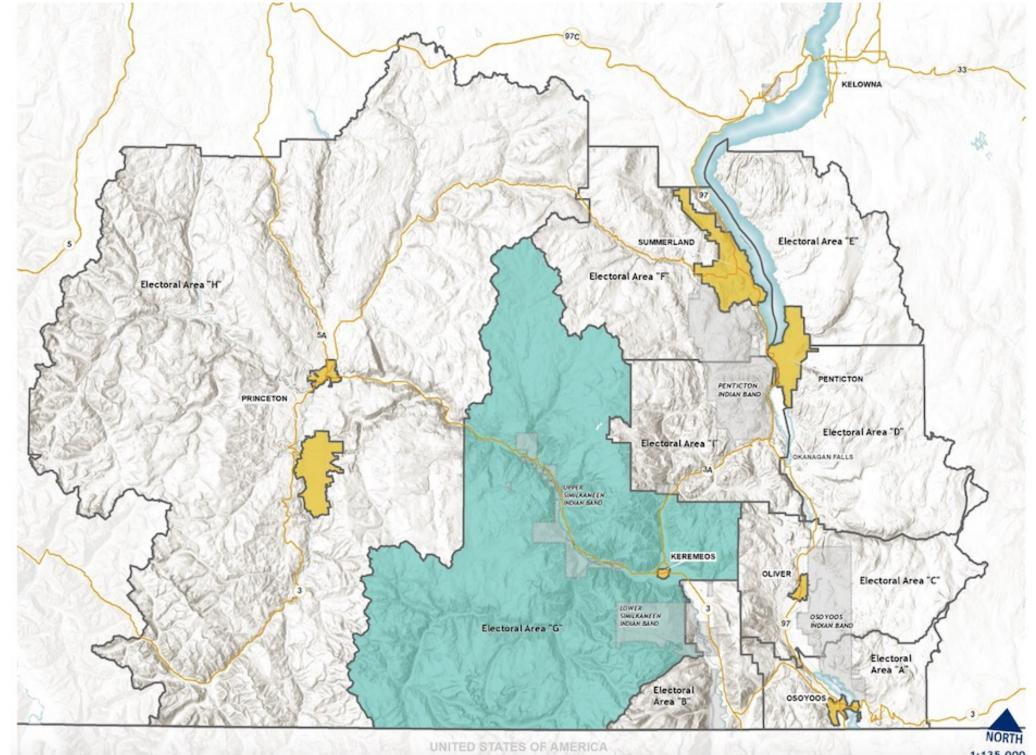
Electoral Area "G"

Official Community Plan Project


Community Profile – Background Report

(October 2020, updated March 2021)






### Demographics



- Relatively stable population
- High seniors population, which is expected to experience the most growth in the coming years
  - Closest assisted living and health care is in Princeton or Keremeos

### Housing

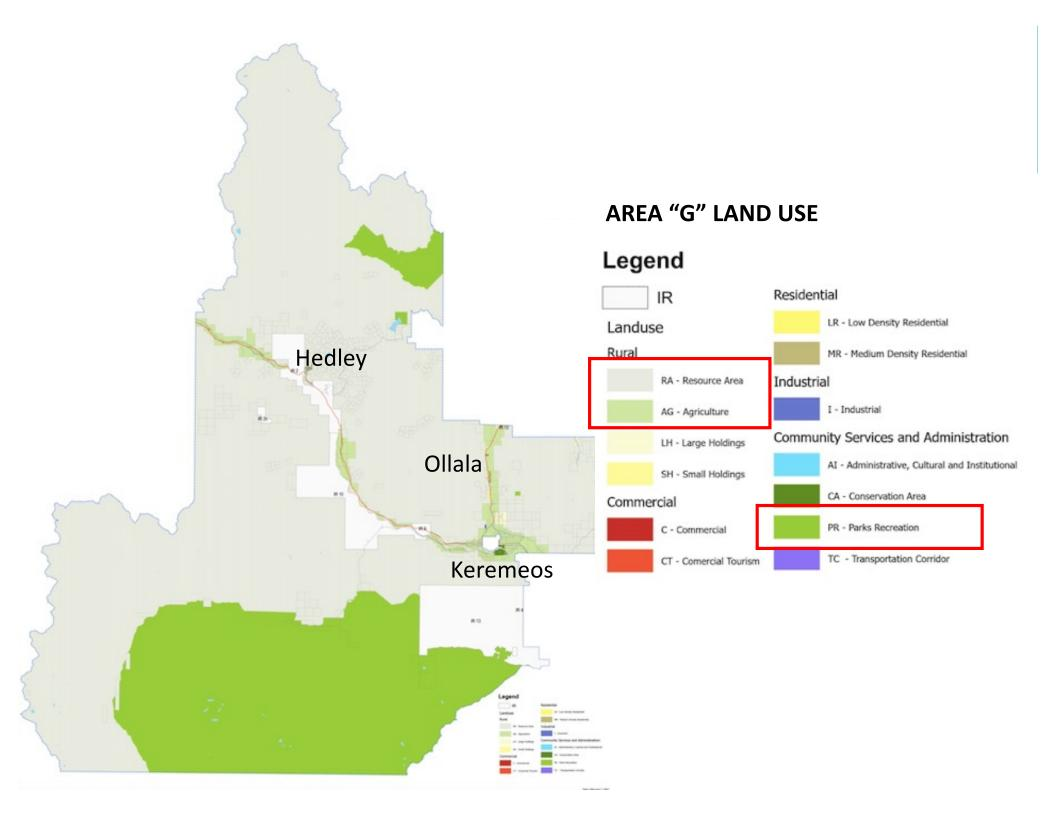


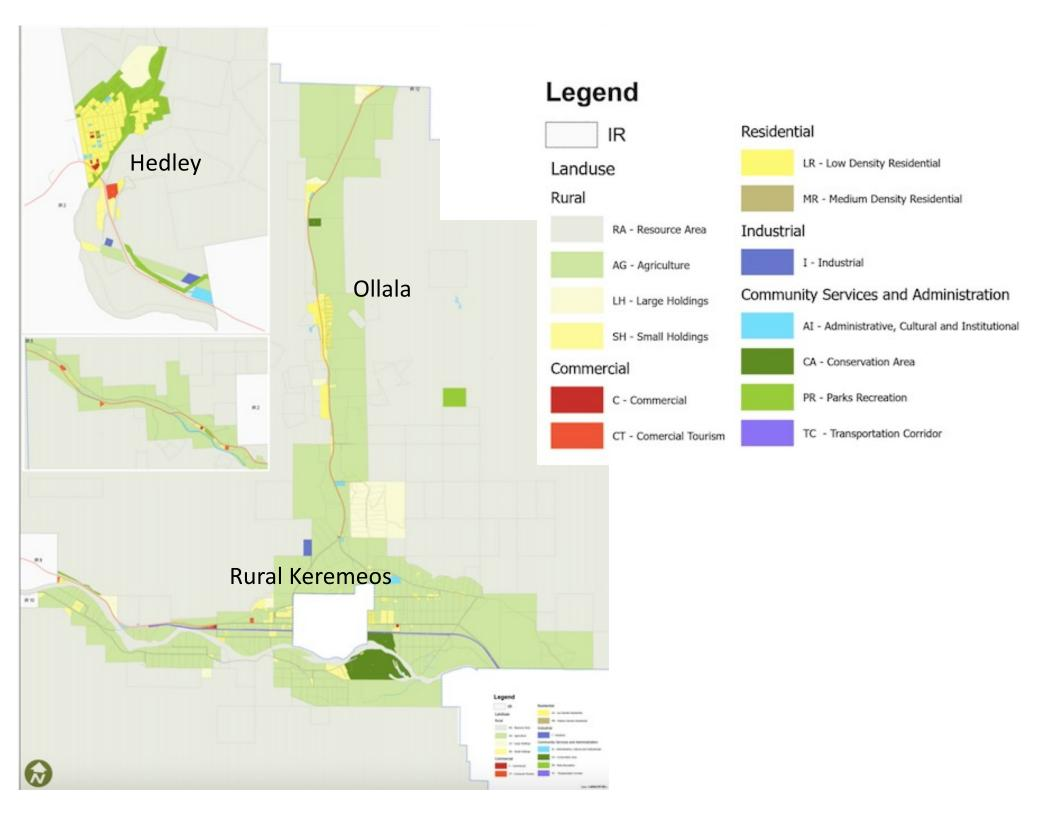
- Housing has become less affordable, as the median home price increased by 32.5%.
- Primary housing type are single family homes (60%)
- **81% own** homes, 19% rent
- Hidden homelessness is a notable challenge
- Limited housing availability in Hedley
- Projected 29-43 new homes needed by 2041 (based on 1-1.5% growth)

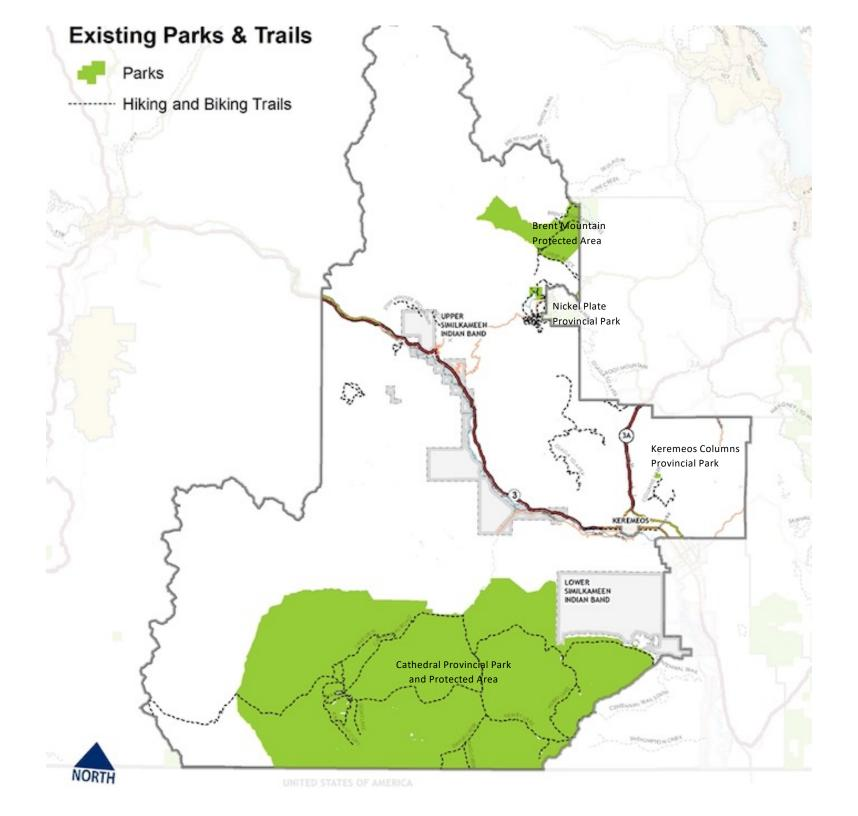
### Land Use and Area Findings



- Key land uses are Resource, Parks/Rec,
   and Agriculture
- A high number of species at risk are found in the area
- Many residents are employed in traditional resource occupations (e.g., agriculture, forestry, fishing, and hunting)
- There are several key Provincial
   Recreation Areas, including two recent expansions to Cathedral Provincial Park, totalling 82 hectares.








### Infrastructure & Servicing

- Solid Waste Management Plan (2011)
  - Increase waste diversion rate from 51% to 73%
  - Keremeos Transfer Station to Campbell Mountain Landfill
  - RDOS Curbside Recycling and Garbage Collection for rural areas
- Water
  - RDOS water system in Ollala (groundwater well) 200 properties
  - Keremeos Irrigation District rural Keremeos (groundwater well)
  - Hedley Improvement District 2 groundwater wells
- No Liquid Waste Management Plan

### Hazards

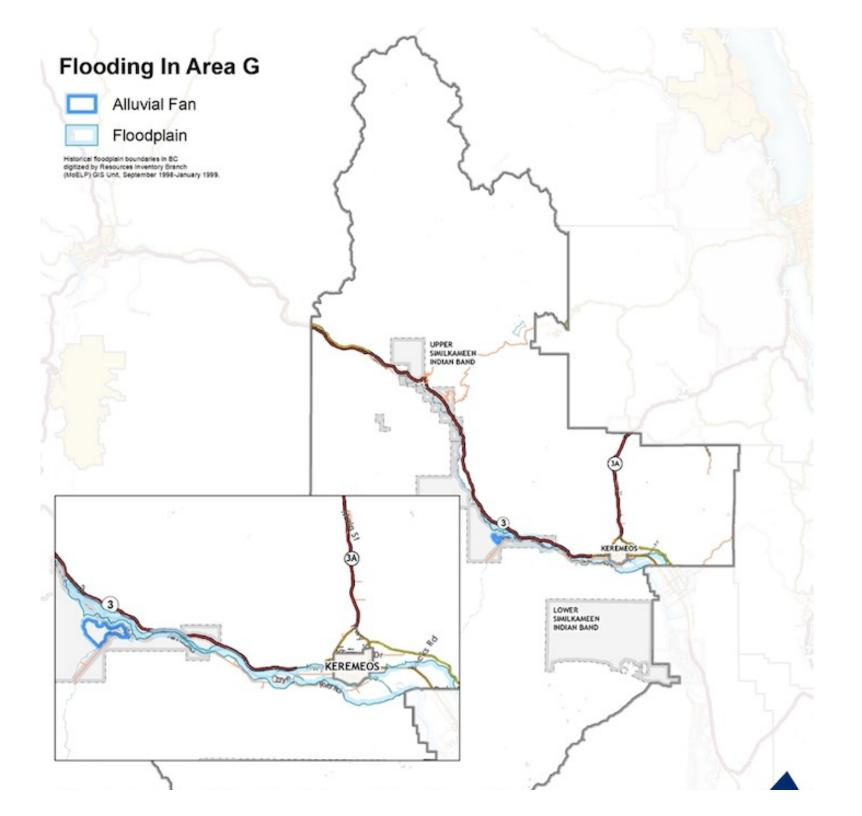


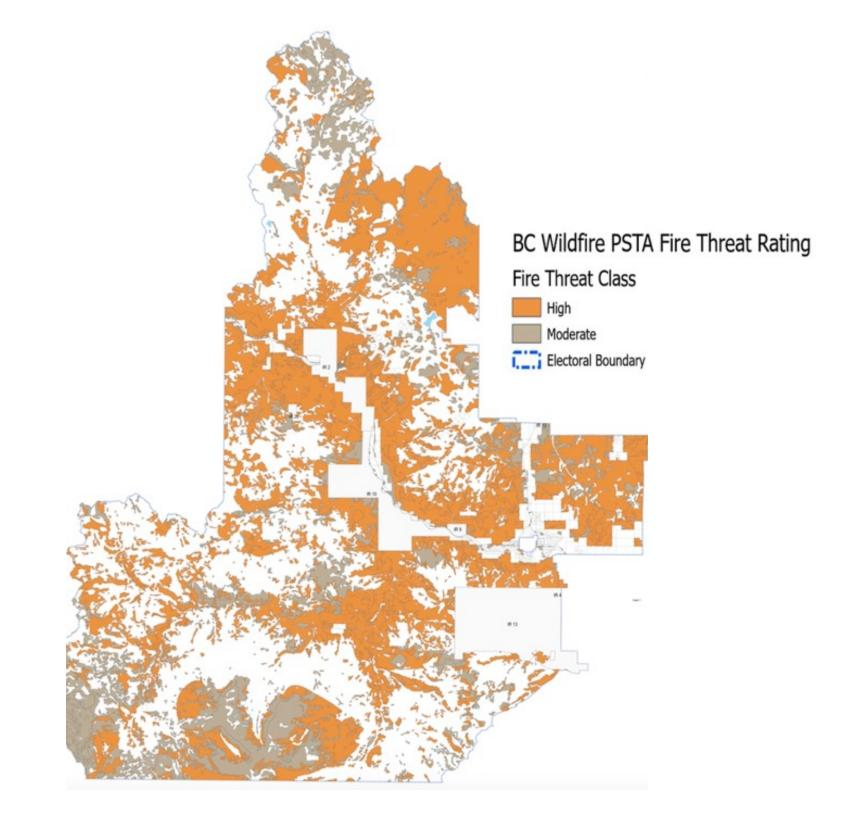
#### Flood Risk

- Increased flood risk and land erosion
- Limited flood risk data available (outdated)


### Wildfire Risk

- PSTA Fire Threat Rating Class for Area
   "G" is rated high to moderate
- Grasslands and timber areas most at risk
- Fuel is primarily located on Crown lands
- Active FireSmart programs

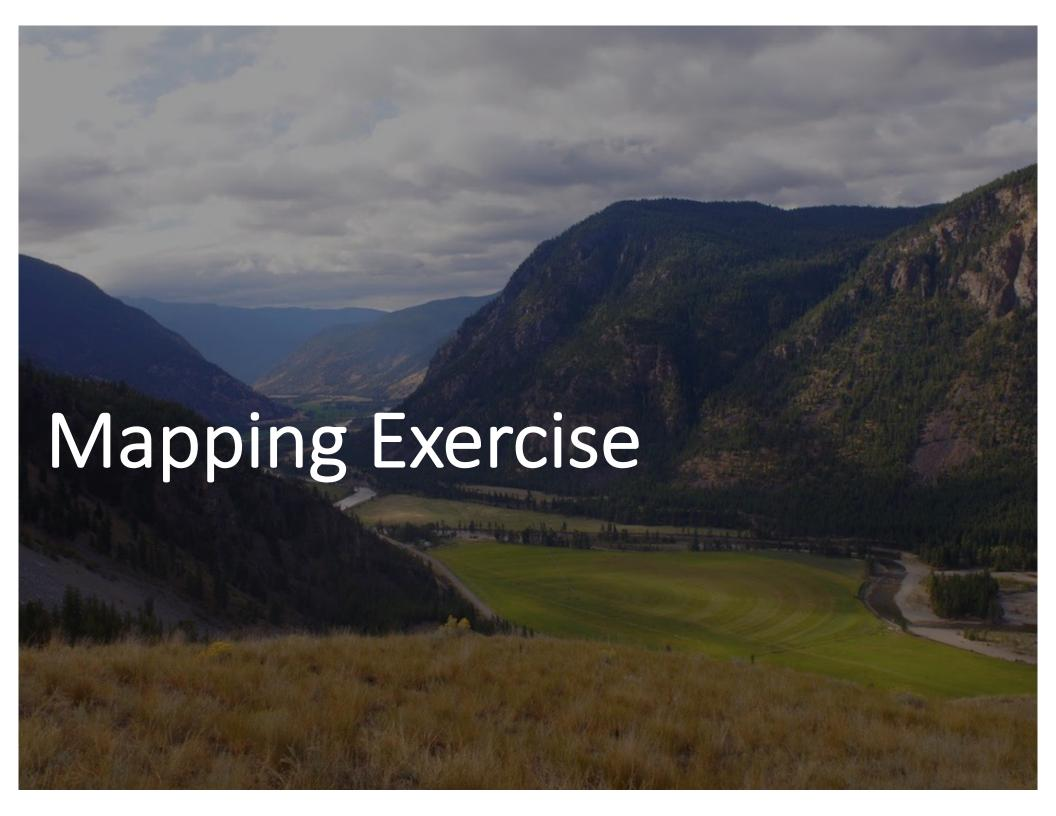




### Key Notes & Information Gaps



- Traditional Territory of the Sylix peoples, USIB and LSIB lands
- Significant settler history in the area, tourism component
- Primarily rural population (concentrated in rural Keremeos)
- Distinct communities (Hedley, Ollala)
- Stable yet aging population
- Limited housing options
- Important ecological areas
- Flood risk, with limited data
- Wildfire risk is growing, some programs in place



### Next Meeting

- Meeting Scheduled for Monday, May 17<sup>th</sup> at 7pm
- Agenda:
  - Review Resident Input (Phase 2)
  - Draft Directions Vision and Framework for the Official Community Plan
  - Looking ahead to Phase 3



- Meeting notes will be emailed with slides & posted on the Regional Connections page
- Further thoughts? Please email <u>anne-marie@ecoplan.ca</u>