REAR YARD

PATIO / DECK

SITE AREA = 2,974.2 SF

DRIVEWAY

NARAMATA CENTRE

LOT 2 ZONING & DEVELOPMENT SUMMARY

LEGAL DESCRIPTIONLOT 2, BLOCK 12, DL 210, SDYD PLAN 519ADDRESSLOT 2, GWENDOLINE AVENUE, NARAMATA, B.C.

, 100 N.C.33	25 7 2, 3 4 2 2 2 2 2 2 2 2 2 2 2 2 2 2 2 2 2 2	10 (171) (171) (171)
ZONING CRITERIA	DEDMITTED	DDODOCED
ZONING	RS1 - Low Density Residential	RS1 - Low Density Residential
PERMITTED USES	Single Detached Dwelling	Single Detached Dwelling
DWELLINGS PER PARCEL	One	One
SETBACKS (Principal Bldg.)	PERMITTED	PROPOSED
FRONT	6.0 metres (19'-8")	3.66 metres (12'-0")
REAR	6.0 metres (19'-8")	over 6.0 metres (19'-8")
SIDE (INTERIOR)	1.5 metres (4'-11")	1.37 metres (4'-6")
SIDE (EXTERIOR)	4.5 metres (14'-9")	n/a
SETBACKS (Accessory Bldg.)		
FRONT	7.5 metres (23'-0")	over 7.5 metres (23'-0")
REAR	1.0 metres (3'-3")	1.0 metres (3'-3")
SIDE (INTERIOR)	1.0 metres (3'-3")	min. 1.0 metres (3'-3")
SIDE (EXTERIOR)	4.5 metres (14'-9")	n/a
MAXIMUM HEIGHT	10.0 metres (32'-9 1/2")	10.0 metres (32'-9 1/2")
MAXIMUM PARCEL COVERAGE	50%	45.4%
MINUMUM BLDG. WIDTH	5.0 metres (16'-5")	6.1 metres (20'-0")
DEVELOPMENT SUMMARY	AREA m2	AREA sf
SITE AREA (m2 / sf)	276.3	2,974.2
BUILDING AREA		
1ST (MAIN) FLOOR	71.9	774.0
2ND (UPPER) FLOOR	75.8	816.0
TOTAL	147.7	1,590.0
SITE / PARCEL COVERAGE		
PRINCIPLE BLDG.	103.2	1,111.0
		·

22.3

125.5

45.4%

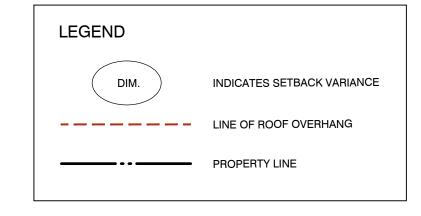
LOT 2 - SITE PLAN SCALE: 1/8" = 1'-0"

Gwendoline Avenue

DETENTION TANK

FRONT YARD





ACCESSORY BLDG.

TOTAL

240.0

1,351.0

45.4%

SITE PLAN & SUMMARY

DWG. NO.

NARAMATA CENTRE

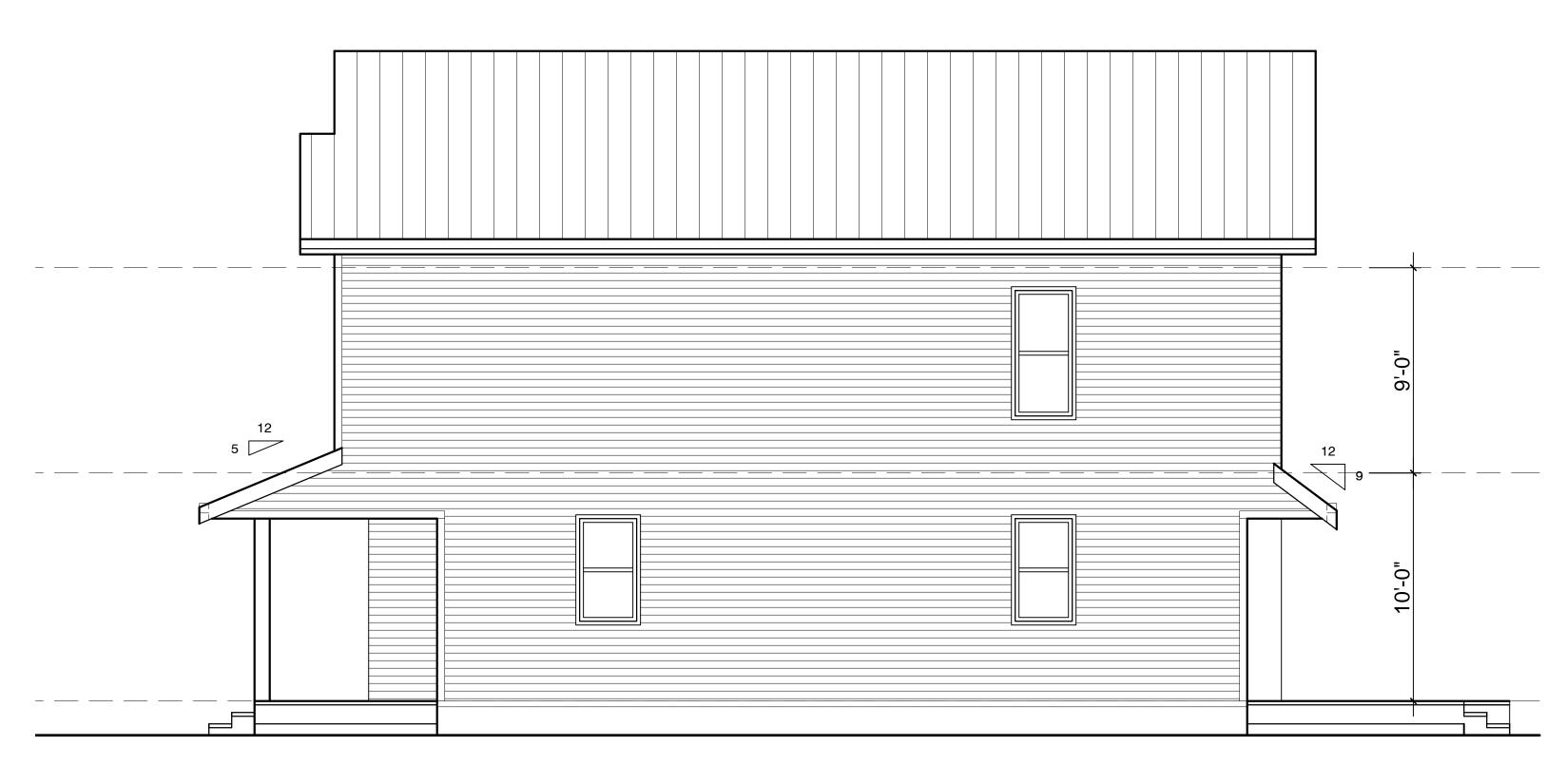


DRAWING TITLE

DWG. NO.

NARAMATA CENTRE





FRONT ELEVATION (SOUTH)

robert brown chesterman

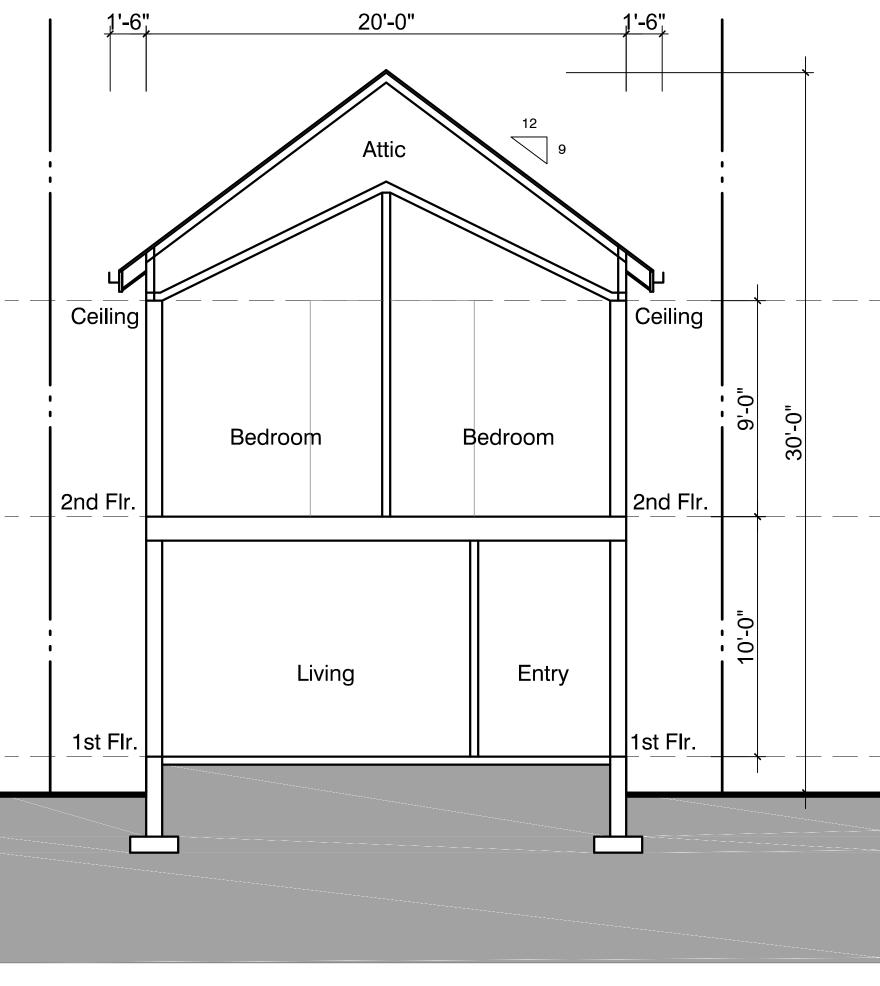
SIDE ELEVATION (EAST)

DRAWING TITLE

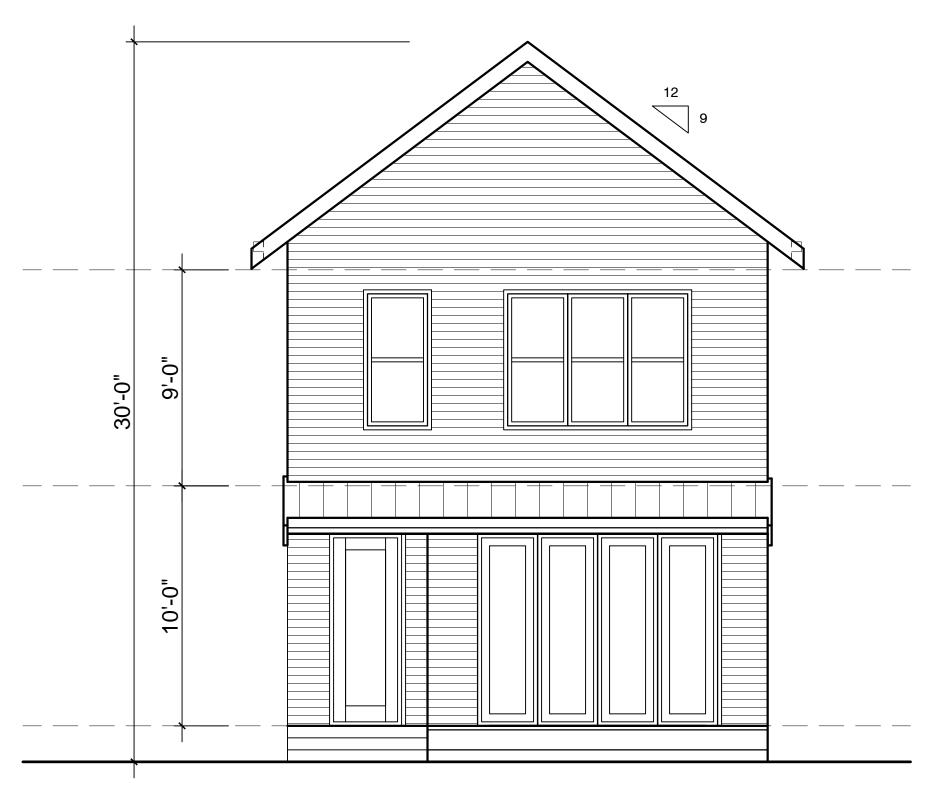
ELEVATIONS

LOT 2

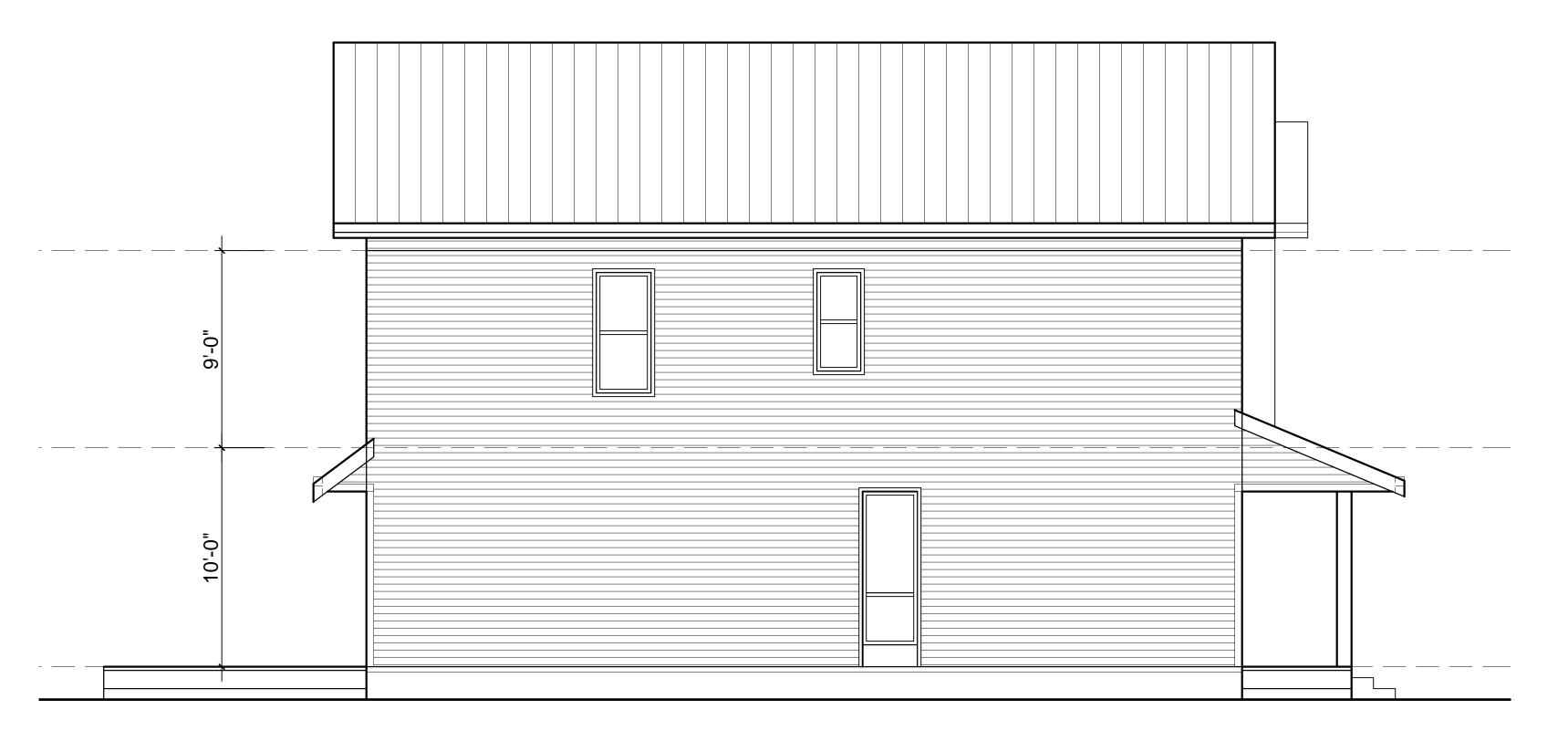
NARAMATA CENTRE



LOT 2 BUILDING SECTION - AA SCALE: 1/4" = 1'-0"



REAR ELEVATION (NORTH)



SIDE ELEVATION (WEST)

DRAWING TITLE

DWG. NO.