# 3205 RUSHBURY, NARAMATA

LAND USE BYLAW AMENDMENT APPLICATION DRAWINGS • 28 JULY 2023

THE TOWNE.

ARCHITECTURAL: STRUCTURAL:

MECHANICAL:

**ELECTRICAL:** 

CIVIL:

LANDSCAPE:

PA201 PROPOSED SITE PLAN / CONTEXT MAP

PA202 SITE INFO / PROJECT SUMMARY

PA203 SURVEY PLAN

PA204 PROPOSED SITE COVERAGE

PA301 PROPOSED CARRIAGE HOUSE LOWER FLOOR PLAN
PA302 PROPOSED CARRIAGE HOUSE MAIN FLOOR PLAN
PA303 PROPOSED CARRIAGE HOUSE UPPER FLOOR PLAN

PA304 PROPOSED POOL CABANA FLOOR PLANS

PA421 BUILDING ELEVATIONS PA422 BUILDING ELEVATIONS PA423 BUILDING ELEVATIONS

PA441 BUILDING SECTIONS

PRELIMINARY NOT FOR CONSTRUCTION

COVER SHEET & DRAWING LIST

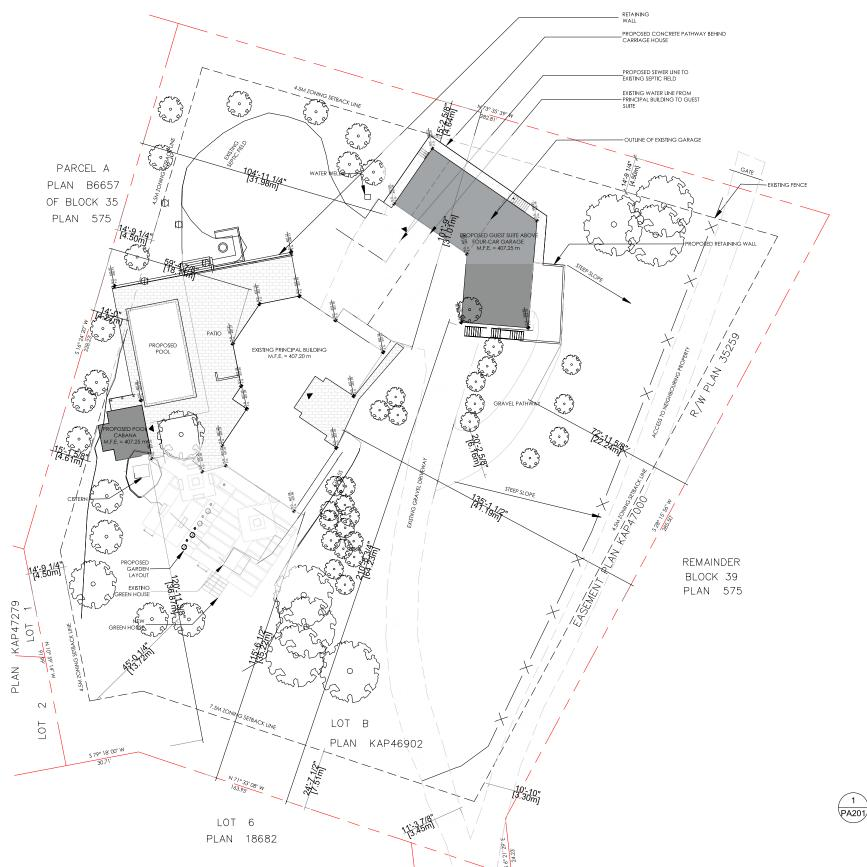
28 JUL 2023

as noted

3205 RUSHBURY, NARAMATA

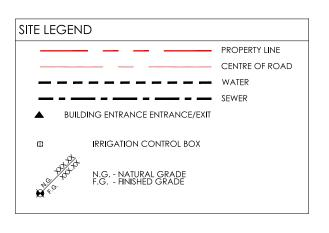
22-191 PROJECT NUMBE





### NOTE:

1. REFER TO SURVEY PLAN FOR IRRIGATION CONTROL BOXES AND SITE GRADING



PROPOSED SITE PLAN / CONTEXT MAP
PA201 Scale: 1" = 20'-0"

### PRELIMINARY NOT FOR CONSTRUCTION

PROPOSED SITE PLAN / CONTEXT MAP

28 JUL 2023

22.191







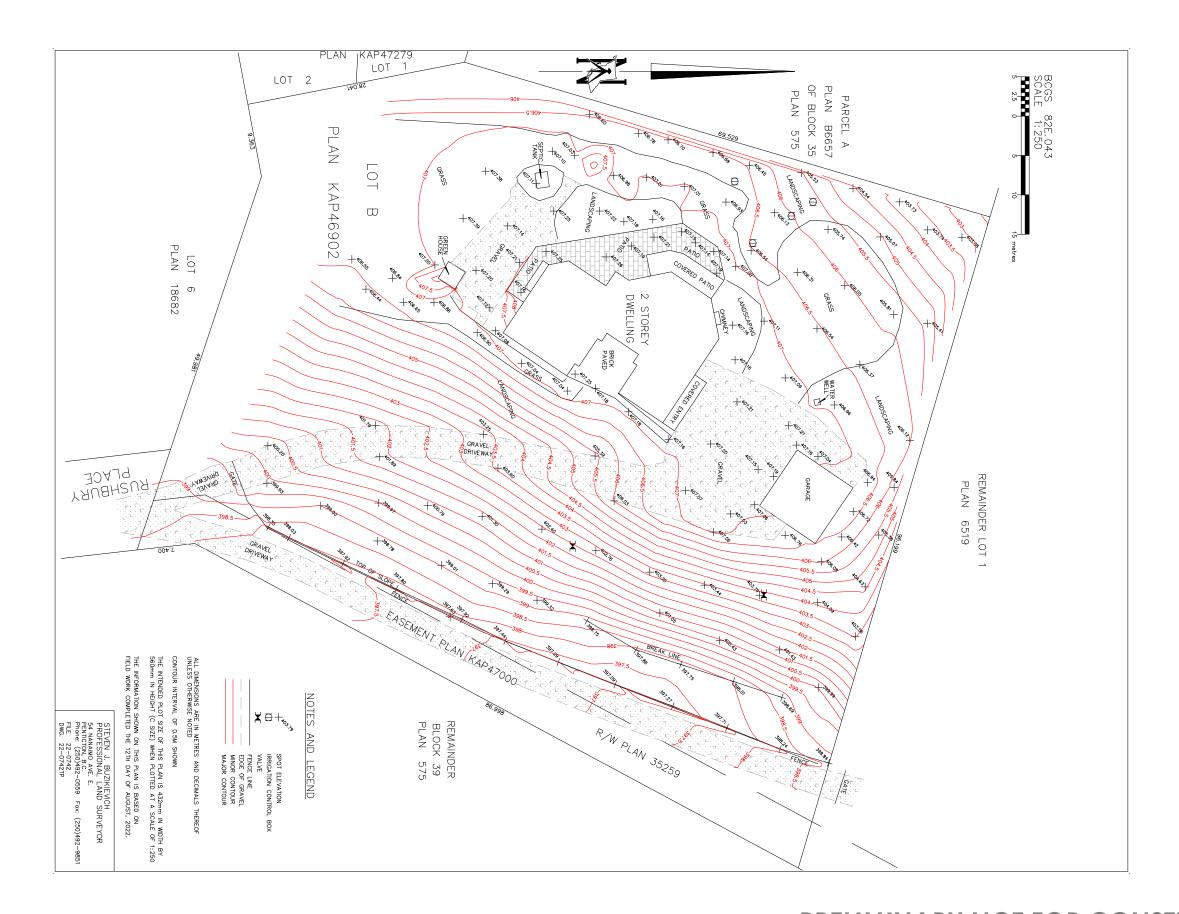
#### BUILDING/SITE SUMMARY

LOT B, PLAN KAP46902, DISTRICT LOT 210, SIMILKAMEEN DIV OF YALE LAND DISTRICT 6881 m² (74, 068,97 ft²) LEGAL DESCRIPTION:

ZONING BYLAW SUMMARY		
	REQUIRED:	PROPOSED:
EXISTING ZONE:	SH2	SH2
PERMITTED USE:	SMALL HOLDINGS	SMALL HOLDINGS
MINIMUM LOT AREA/PARCEL SIZE:	5000 m²	6881 m²
MINIMUM PARCEL WIDTH	23M	85M
NET FLOOR AREA:	N/A	N/A
MAXIMUM FLOOR AREA RATIO (FAR):	N/A	N/A
SITE COVERAGE AREA	1720 m² MAX (RESTR. BY SITE COV.)	EXIST. PRINCIPAL BLDG : 483 m² ACCESSORY BLDG (PRINCIPAL BUILDING GARAGE) POOL & PATIO : 233m² POOL HOUSE : 25 m² TOTAL : 955 m² [10,280 ft²]
GROSS FLOOR AREA	- - 125 m² -	EXIST, PRINCIPAL BLDG : 372 m² ACCESSORY BLDG (PRINCIPAL BUILDING GARAGE] : 287 m² ACCESSORY DWELLING : 125m² POOL HOUSE : 25 m² TOTAL : 809 m² [8,708 ff]
MAXIMUM SITE COVERAGE:	25%	13.9 %
MAXIMUM HEIGHT:	PRINCIPAL BLDG :10.0 m GUEST SUITE :10.0 m	7.6 m AVG, FIN, GRADE CALCULATION 407 25m + 407 25m + 407 25m + 406 27m + 404 16m + 404 38m/6 AVG, FIN, GRADE :406.69m BUILDING HEIGHT :8.5m
SETBACKS (PRINCIPAL & ACC. BLDG)		
FRONT YARD:	7.5 m	7.5 m
INTERIOR SIDE YARD:	4.5 m	4.5 m
EXTERIOR SIDE YARD:	4.5 m	4.5 m
REAR YARD:	4.5 m	4.5 m

# PRELIMINARY NOT FOR CONSTRUCTION

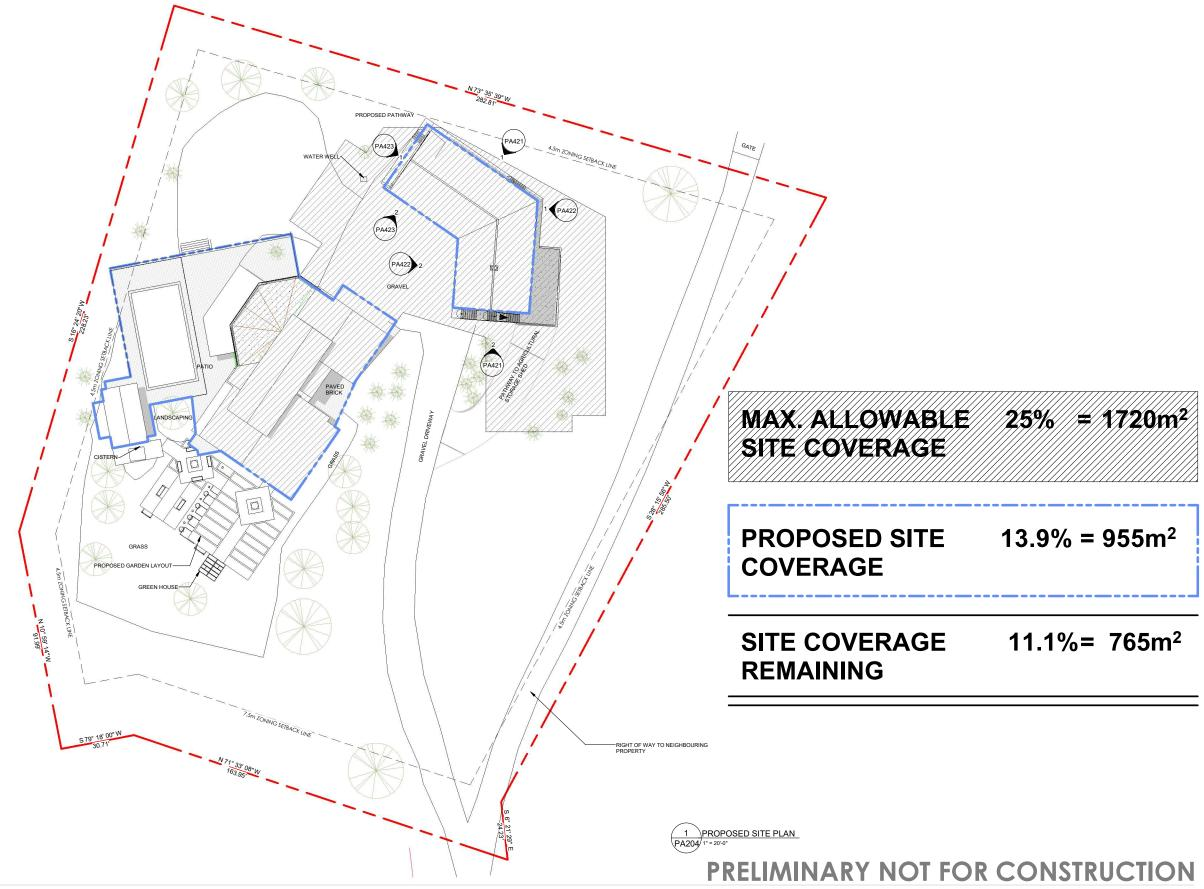




28 JUL 2023

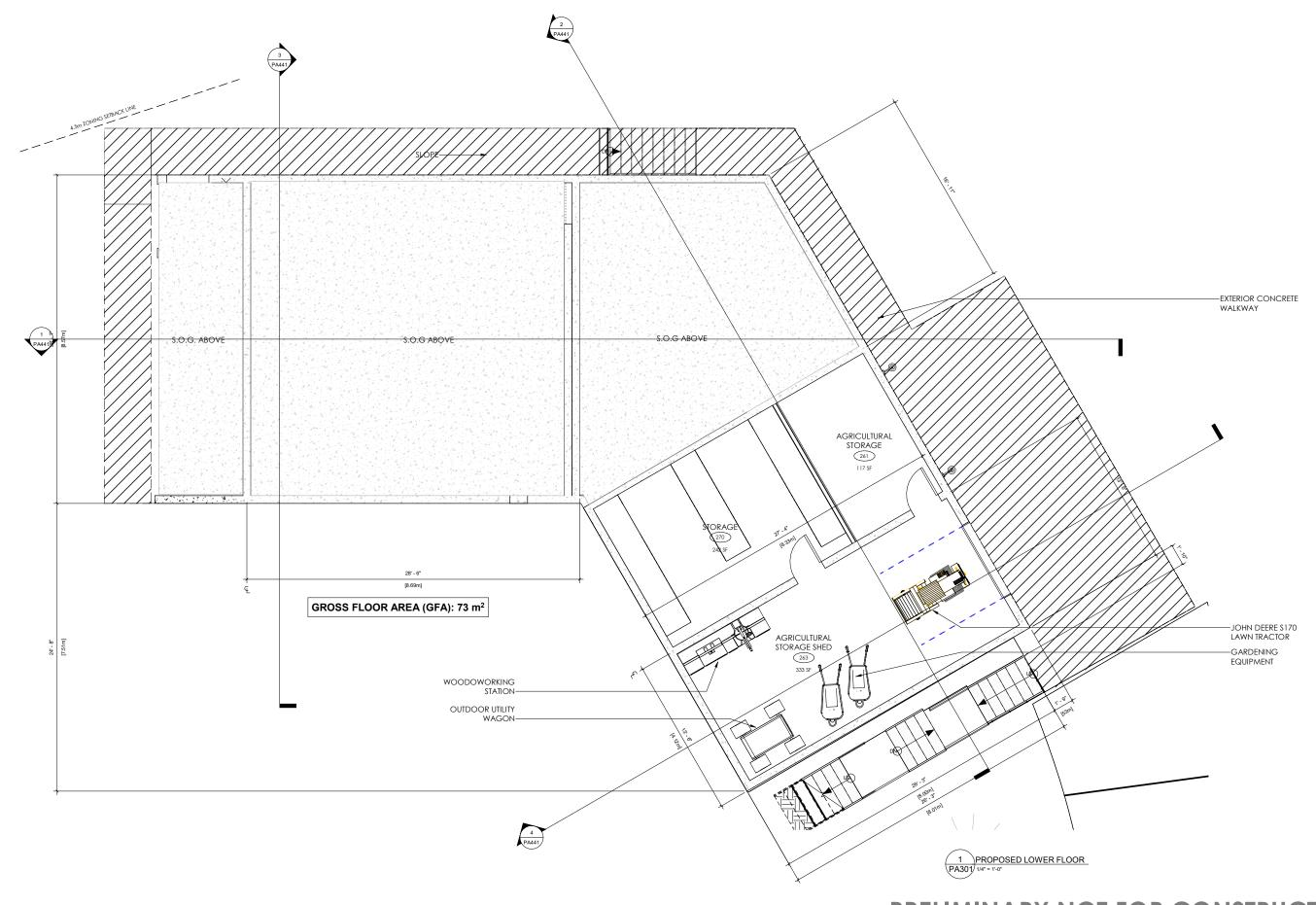
PA203 22.191



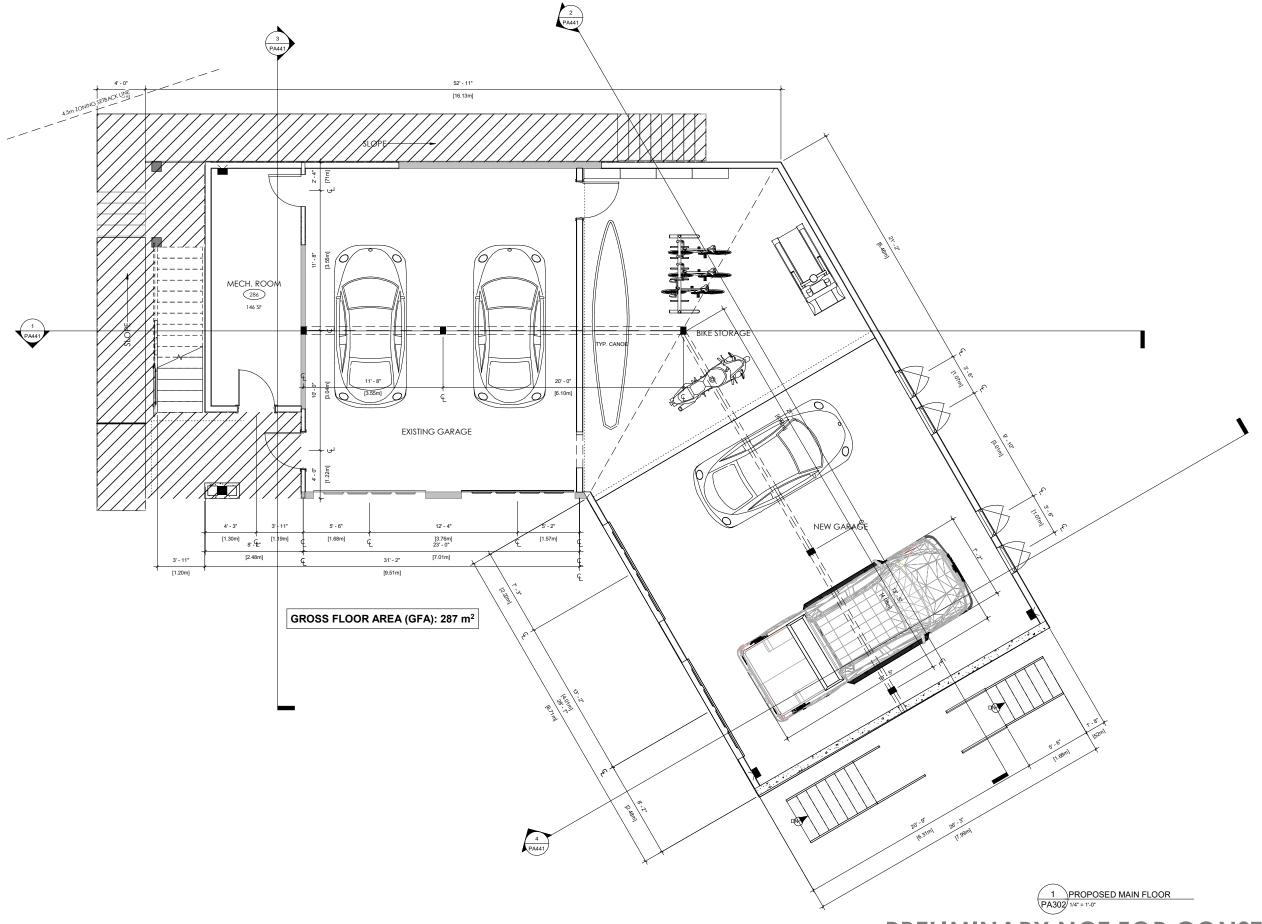






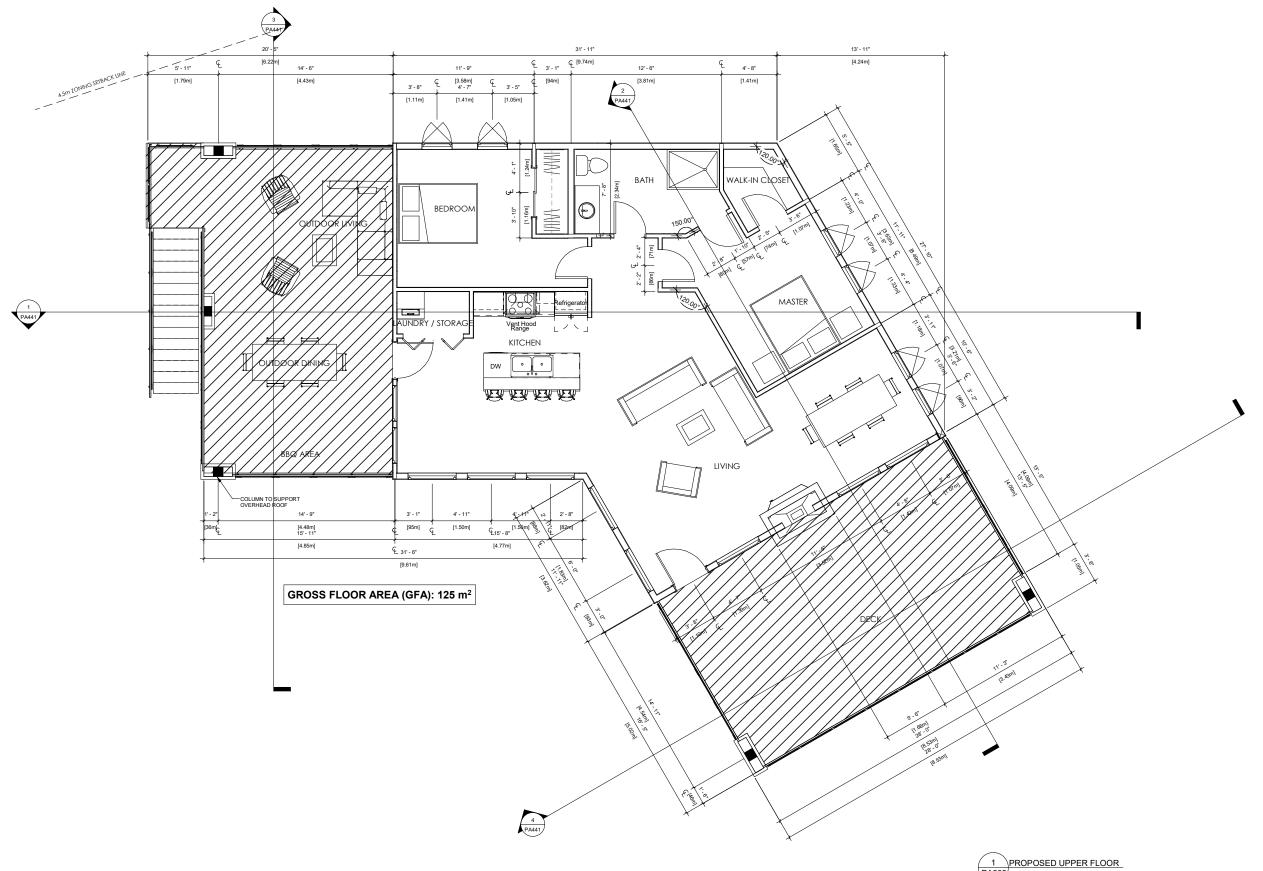








PROPOSED CARRIAGE HOUSE MAIN FLOOR PLAN DRAWING TITLE

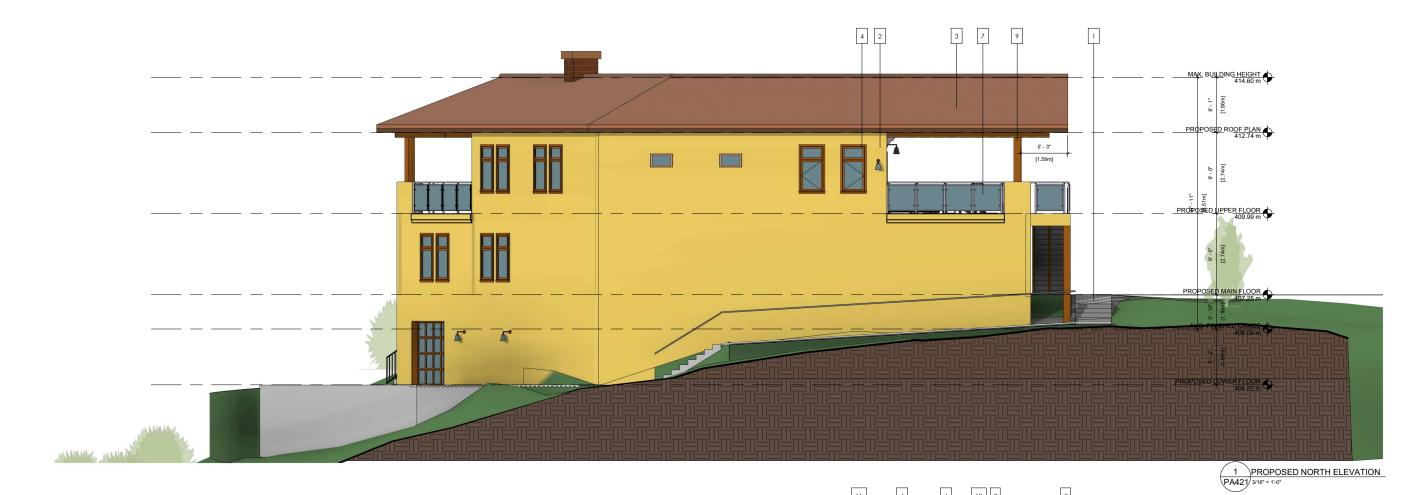




PROPOSED CARRIAGE HOUSE UPPER FLOOR PLAN DRAWING TITLE

PPER FLOOR PLAN
DRAWING TITLE

28 JUL 2023
DATE
HALFSIZE PLOT:
REDUCE SCALE BY 50%
ALACE BY 50%
REDUCE SCALE BY 50%





1 CONCRETE STEPS

5 METAL RAILING

9 TIMBER COLUMN 10 TIMBER TRUSS

2 STUCCO, YELLOW 3 CLAY TILES , BROWN 6 BRICK CHIMNEY

7 METAL AND GLASS RAILING

11 HALF-GLAZED WOOD DOOR

4 WINDOWS, WOOD FRAMES & MULLIONS 8 GLAZED AND WOOD, OVERHEAD DOOR 12 FULLY-GLAZED DOOR, WOOD FRAMES & MULLIONS

PRELIMINARY NOT FOR CONSTRUCTION

BUILDING ELEVATIONS

DRAWING TITLE

28 JUL 2023 As indicated





2 PROPOSED WEST ELEVATION PA422 3/16" = 1'-0"

# PRELIMINARY NOT FOR CONSTRUCTION

BUILDING ELEVATIONS

DRAWING TITLE

28 JUL 2023 As indicated

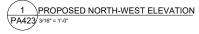
22-191 PROJECT NUMBER

3205 RUSHBURY, NARAMATA









BUILDING ELEVATIONS

DRAWING TITLE

28 JUL 2023 As indicated

DATE HALFSIZE PLOT:
REDUCE SCALE BY 50% 3205 RUSHBURY, NARAMATA





104 - 259 BACKSTREET BOULEVARD PENTICTON, BC, CANADA V2A 0G4 T: 250-492-3143 W: MADSTUDIO.CA

PRELIMINARY NOT FOR CONSTRUCTION

28 JUL 2023 3/16" = 1'-0"

PA441 3205 RUSHBURY, NARAMATA 22-191