BYLAW	NO.	2451	.31

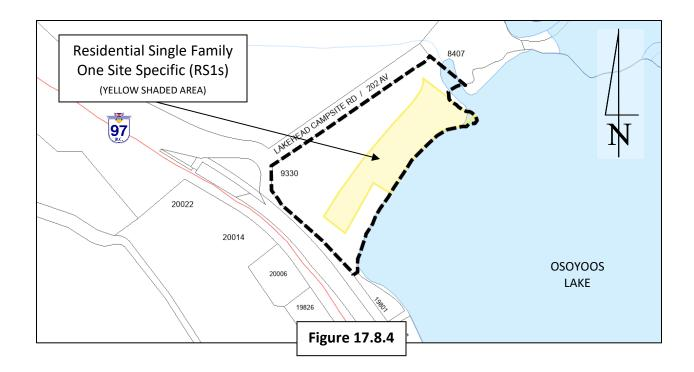
#### **REGIONAL DISTRICT OF OKANAGAN-SIMILKAMEEN**

BYLAW NO. 2451.31, 2021

### A Bylaw to amend the Electoral Area "A" Zoning Bylaw No. 2451, 2008

The REGIONAL BOARD of the Regional District of Okanagan-Similkameen in open meeting assembled, ENACTS as follows:

- 1. This Bylaw may be cited for all purposes as the "Electoral Area "A" Zoning Amendment Bylaw No. 2541.31, 2008."
- 2. The "Electoral Area "A" Zoning Bylaw No. 2451, 2008" is amended by:
  - i) adding a new sub-section 17.8.4 under Section 17.8 (Site Specific Residential Single Family One Provisions) to read as follows:
    - .4 in the case of an approximately 0.85 ha area of the land described as Lot 1, Plan KAP22229, District Lot 2450S, SDYD, Portion L 677 (9330 202<sup>nd</sup> Avenue), and shown shaded yellow on Figure 17.8.4:
      - a) despite Section 11.1.4, the minimum parcel width for subdivision shall be 14.0 metres.



- 3. The Official Zoning Map, being Schedule '2' of the Electoral Area "A" Zoning Bylaw No. 2451, 2008, is amended by changing the land use designation on:
  - i) an approximately 20.2 ha part of the land described as Lot 675, Plan KAP2066, District Lot 2450S, SDYD, Except Plan 22229, 43613 & H9726, and shown shaded green on Schedule 'B', which forms part of this Bylaw, from Agriculture One (AG1) to Conservation Area (CA).
  - ii) an approximately 4.35 ha part of the land described as Lot 675, Plan KAP2066, District Lot 2450S, SDYD, Except Plan 22229, 43613 & H9726, and shown shaded blue on Schedule 'B', which forms part of this Bylaw, from Agriculture One (AG1) to Residential Single Family One (RS1);
  - iii) an approximately 2.43 ha part of the land described as Lot 1, Plan KAP22229, District Lot 2450S, SDYD, Portion L 677, and shown shaded red on Schedule 'B', which forms part of this Bylaw, from Medium Density Residential One (RM1) to Residential Single Family One (RS1);
  - iv) an approximately 0.41 ha part of the land described as Lot 1, Plan KAP22229, District Lot 2450S, SDYD, Portion L 677, and shown shaded turquoise on Schedule 'B', which forms part of this Bylaw, from Medium Density Residential One (RM1) to Residential Single Family One Site Specific (RS1s).
  - v) an approximately 1.4 ha part of the land described as Lot 1, Plan KAP22229, District Lot 2450S, SDYD, Portion L 677, and shown shaded orange on Schedule 'B', which forms part of this Bylaw, from Campground Commercial (CT2) to Residential Single Family One Site Specific (RS1s).

- vi) an approximately 0.17 ha part of the land described as Lot 1, Plan KAP22229, District Lot 2450S, SDYD, Portion L 677, and Lot 675, Plan KAP2066, District Lot 2450S, SDYD, Except Plan 22229, 43613 & H9726, and shown shaded yellow on Schedule 'C', which forms part of this Bylaw, from Medium Density Residential One (RM1) to Parks and Recreation (PR).
- vii) an approximately 0.237 ha part of the land described as Lot 1, Plan KAP22229, District Lot 2450S, SDYD, Portion L 677, and shown shaded purple on Schedule 'C', which forms part of this Bylaw, from Campground Commercial (CT2) to Parks and Recreation (PR).

READ A FIRST AND SECOND TIME this 8 <sup>th</sup> day of July, 20	021.
PUBLIC HEARING held on this 18 <sup>th</sup> day of August, 2021.	
READ A THIRD TIME this day of, 20	021.
I hereby certify the foregoing to be a true and correct Amendment Bylaw No. 2451.31, 2008" as read a Third day of, 2021.	
Dated at Penticton, BC this day of, 20	021.
Corporate Officer	
Approved pursuant to Section 52(3) of the <i>Transportati</i>	on Act this day of, 2021.
For the Minister of Transportation & Infrastructure	
ADOPTED this day of, 2021.	
Board Chair Co	prporate Officer

# Regional District of Okanagan-Similkameen

101 Martin St, Penticton, BC, V2A-5J9

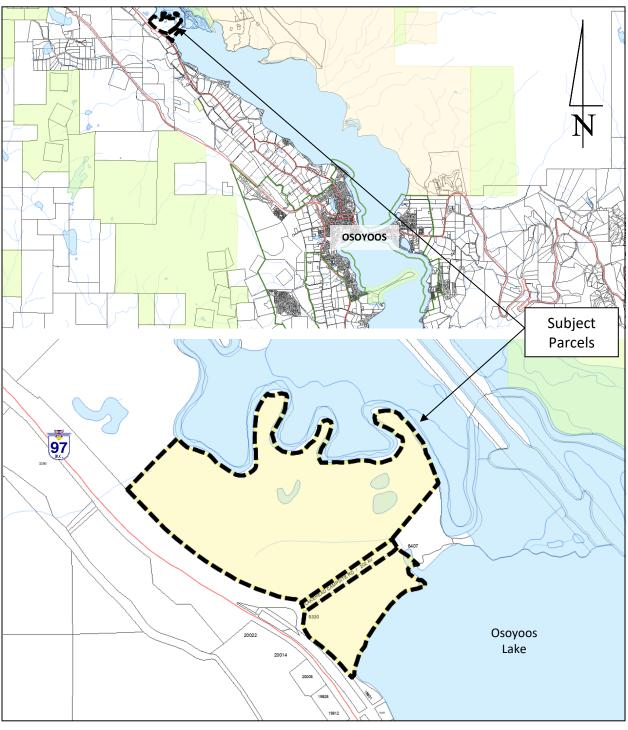
Tel: 250-492-0237 Email: info@rdos.bc.ca



Amendment Bylaw No. 2451.31, 2021

File No. A2021.003-ZONE





### Regional District of Okanagan-Similkameen

101 Martin St, Penticton, BC, V2A-5J9

Tel: 250-492-0237 Email: info@rdos.bc.ca



Amendment Bylaw No. 2451.31, 2021 File No. A2021.003-ZONE Schedule 'B' Amend Zoning Bylaw No. 2451, 2008: from: Agriculture One (AG1) Conservation Area (CA) (GREEN SHADED AREA) pl.KAP2066 Amend Zoning Bylaw No. 2451, 2008: from: Agriculture One (AG1) Residential Single Family One (RS1) (BLUE SHADED AREA) Amend Zoning Bylaw No. 2451, 2008: from: Medium Density Residential One (RM1) Residential Single Family One (RS1) (RED SHADED AREA) Amend Zoning Bylaw No. 2451, 2008: from: Campground Commercial (CT2) Residential Single Family One Site Specific (RS1s) (TURQUOISE SHADED AREA) pl.KAP22229 Amend Zoning Bylaw No. 2451, 2008: Osoyoos Lake Osoyoos from: Campground Commercial (CT2) Lake Residential Single Family One Site Specific (RS1s) 406 (ORANGE SHADED AREA)

> Amendment Bylaw No. 2451.31, 2021 (A2021.003-ZONE) Page 5 of 6

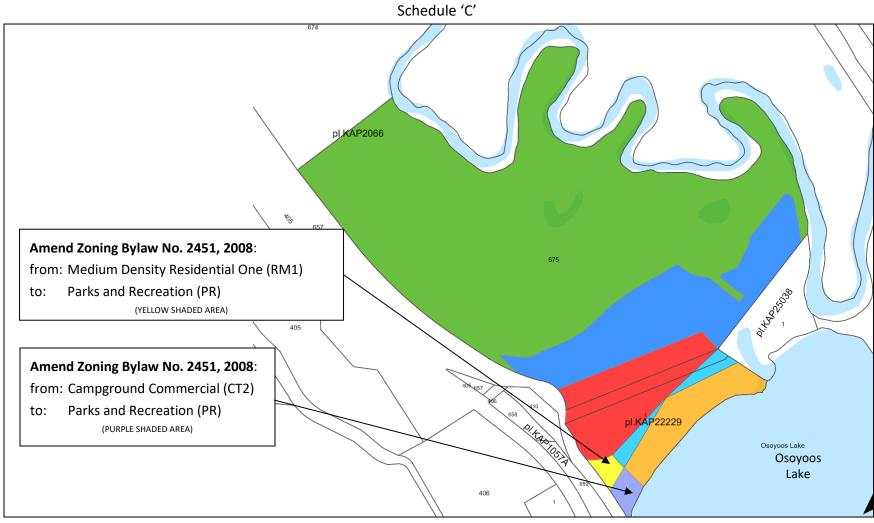
## Regional District of Okanagan-Similkameen

101 Martin St, Penticton, BC, V2A-5J9

Tel: 250-492-0237 Email: <u>info@rdos.bc.ca</u>



Amendment Bylaw No. 2451.31, 2021 File No. A2021.003-ZONE



Amendment Bylaw No. 2451.31, 2021 (A2021.003-ZONE) Page 6 of 6