

Development Variance Permit

		FILE NO.: I2022.013-DVP
Owner:	Agent:	

GENERAL CONDITIONS

- 1. This Development Variance Permit is issued subject to compliance with all of the bylaws of the Regional District of Okanagan-Similkameen applicable thereto, except as specifically varied or supplemented by this Permit.
- 2. The land described shall be developed strictly in accordance with the terms and conditions and provisions of this Permit, and any plans and specifications attached to this Permit that shall form a part thereof.
- 3. Where there is a conflict between the text of the permit and permit drawings or figures, the drawings or figures shall govern the matter.
- 4. This Development Variance Permit is not a Building Permit.

APPLICABILITY

5. This Development Variance Permit is substantially in accordance with Schedules 'A' through L', and applies to and only to those lands within the Regional District described below, and any and all buildings, structures and other development thereon:

Legal Description: Lot 1, Block 15, District Lot 105S, SDYD, Plan 763

Civic Address: 130 Ponderosa Ave

Parcel Identifier (PID): 008-792-429 Folio: I-01415.000

CONDITIONS OF DEVELOPMENT

- 6. The land specified in Section 5 may be developed in accordance with the following variances to the Okanagan Valley Zoning Bylaw No. 2800, 2022, in the Regional District of Okanagan-Similkameen:
 - a) the minimum rear parcel line setback for a principal building in the Low Density Residential Two (RS2) Zone, as prescribed in Section 16.2.5(a)(ii), is varied:

i) from: 7.5 metres

to: 6.0 metres to the outermost projection as shown on Schedule 'B'.

- b) the minimum interior side parcel line setback for a principal building in the Low Density Residential Two (RS2) Zone, as prescribed in Section 16.2.5(a)(iii), is varied:
 - i) from: 1.5 metres

to: 1.2 metres to the outermost projection as shown on Schedule 'B'.

- c) the minimum exterior side parcel line setback for a principal building in the Low Density Residential Two (RS2) Zone, as prescribed in Section 16.2.5(a)(iv), is varied:
 - i) from: 4.5 metres

to: 1.2 metres to the outermost projection as shown on Schedule 'B'.

COVENANT REQUIREMENTS

7. Not Applicable

SECURITY REQUIREMENTS

8. Not applicable

EXPIRY OF PERMIT

- 9. The development shall be carried out according to the following schedule:
 - a) In accordance with Section 504 of the *Local Government Act* and subject to the terms of the permit, if the holder of this permit does not substantially start any construction with respect to which the permit was issued within two (2) years after the date it was issued, the permit lapses.
 - b) Lapsed permits cannot be renewed; however, an application for a new development permit can be submitted.

Authorising resolution passed by the Regional Board on, 2	022.
B. Newell, Chief Administrative Officer	

101 Martin St, Penticton, BC, V2A-5J9

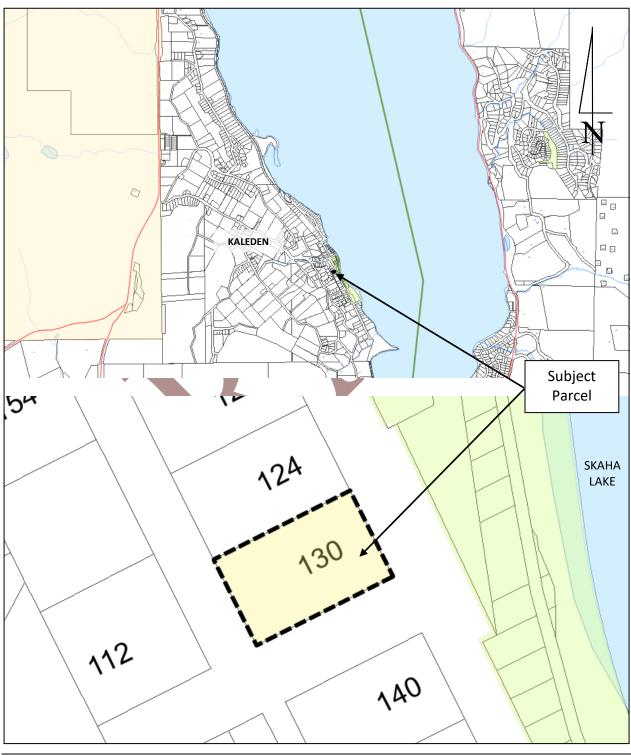
Tel: 250-492-0237 Email: planning@rdos.bc.ca



Development Variance Permit

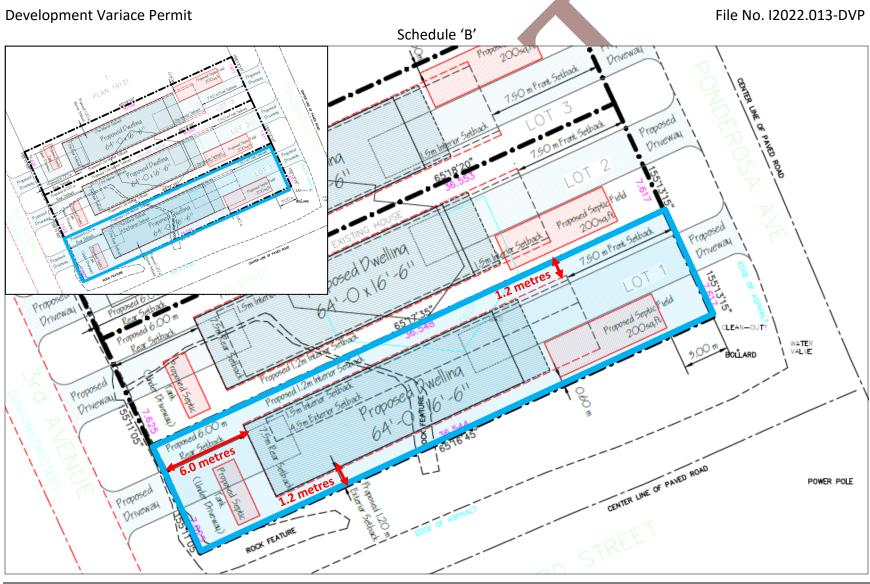
File No. I2022.013-DVP





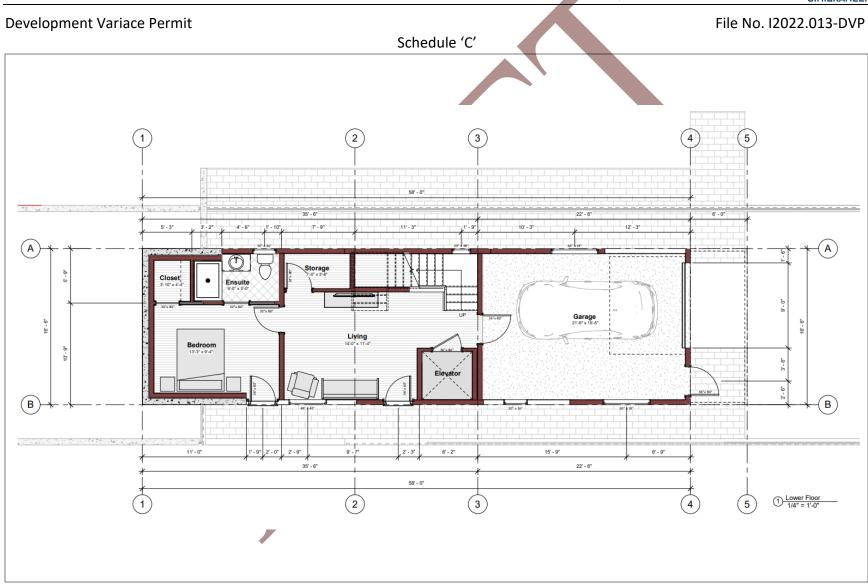
101 Martin St, Penticton, BC, V2A-5J9





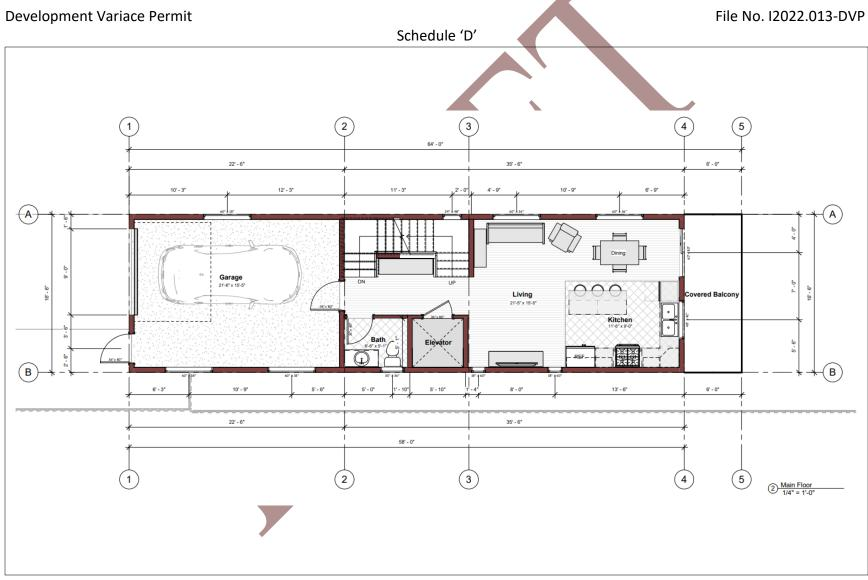
101 Martin St, Penticton, BC, V2A-5J9





101 Martin St, Penticton, BC, V2A-5J9





101 Martin St, Penticton, BC, V2A-5J9

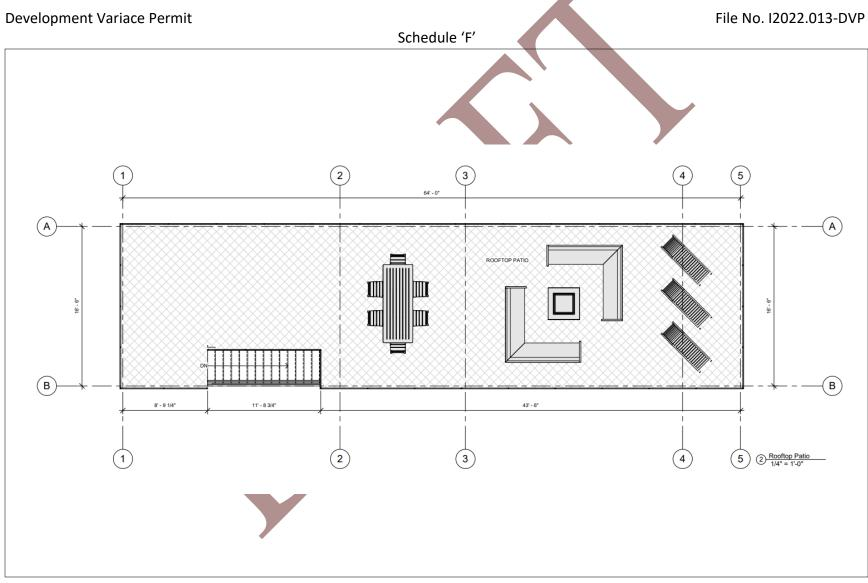
Telephone: 250-492-0237 Email: info@rdos.bc.ca



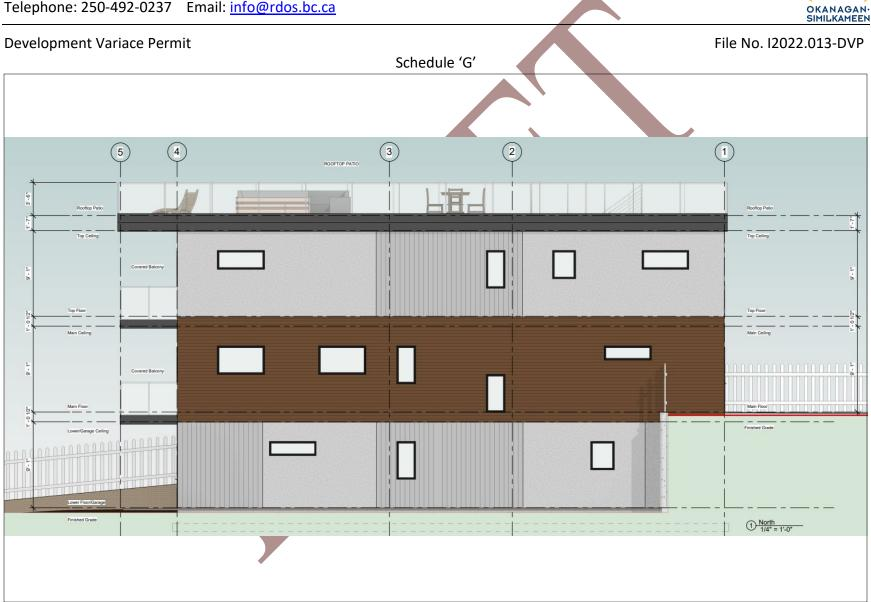
Development Variace Permit File No. I2022.013-DVP Schedule 'E' 2 22" - 6" 13' - 0" 22' - 6" 6' - 0" WIC Bedroom 12'-0" x 11'-5" Covered Balcony Covered Balcony (B) 29" - 0"

101 Martin St, Penticton, BC, V2A-5J9





101 Martin St, Penticton, BC, V2A-5J9



101 Martin St, Penticton, BC, V2A-5J9

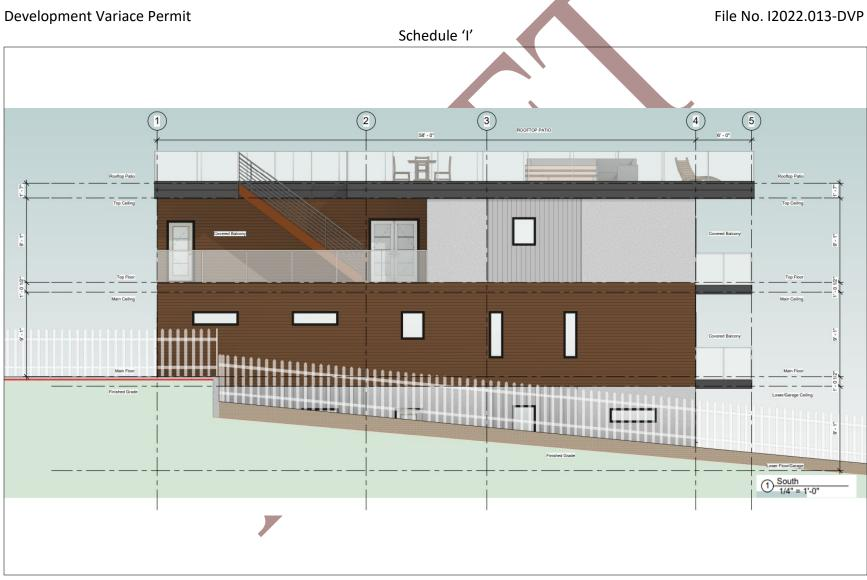
Telephone: 250-492-0237 Email: info@rdos.bc.ca



Development Variace Permit File No. I2022.013-DVP Schedule 'H' 2 East 1/4" = 1'-0"

101 Martin St, Penticton, BC, V2A-5J9





101 Martin St, Penticton, BC, V2A-5J9

Telephone: 250-492-0237 Email: info@rdos.bc.ca



Development Variace Permit

File No. I2022.013-DVP



101 Martin St, Penticton, BC, V2A-5J9





101 Martin St, Penticton, BC, V2A-5J9

Telephone: 250-492-0237 Email: info@rdos.bc.ca



File No. I2022.013-DVP

Development Variace Permit

Schedule 'L'







3 East Elevation







(5) West Elevation