

# Development Variance Permit

FILE NO.: E2021.022-DVP

Owner:

Agent:

### GENERAL CONDITIONS

- 1. This Development Variance Permit is issued subject to compliance with all of the bylaws of the Regional District of Okanagan-Similkameen applicable thereto, except as specifically varied or supplemented by this Permit.
- 2. The land described shall be developed strictly in accordance with the terms and conditions and provisions of this Permit, and any plans and specifications attached to this Permit that shall form a part thereof.
- 3. Where there is a conflict between the text of the permit and permit drawings or figures, the drawings or figures shall govern the matter.
- 4. This Development Variance Permit is not a Building Permit.

### APPLICABILITY

5. This Development Variance Permit is substantially in accordance with Schedules 'A', 'B', 'C' and 'D' and applies to and only to those lands within the Regional District described below, and any and all buildings, structures and other development thereon:

Legal Description:	Lot 8, Plan KAP1487	4, District Lot 210, SDYD
Civic Address:	35 Robinson Point Road	
Parcel Identifier (PID):	008-925-887	Folio: E-00657.035

### CONDITIONS OF DEVELOPMENT

- 6. The land specified in Section 5 may be developed in accordance with the following variances to the Electoral Area "E" Zoning Bylaw No. 2459, 2008, in the Regional District of Okanagan-Similkameen:
  - a) the minimum front parcel line setback for an accessory building in the Residential Single Family One (RS1) Zone, as prescribed in Section 11.1.6(b)(i), is varied:

- i) from: 7.5 metres
  - to: 0.0 metres to the outermost projection as shown on Schedule 'B'.
- b) the minimum side parcel line setback for an accessory building in the Residential Single Family One (RS1) Zone, as prescribed in Section 11.1.6(b)(iv), is varied:
  - i) from: 3.0 metres
    - to: 0.0 metres to the outermost projection as shown on Schedule 'B'.

### **COVENANT REQUIREMENTS**

7. Not Applicable

### SECURITY REQUIREMENTS

8. Not applicable

### **EXPIRY OF PERMIT**

- 9. The development shall be carried out according to the following schedule:
  - a) In accordance with Section 504 of the *Local Government Act* and subject to the terms of the permit, if the holder of this permit does not substantially start any construction with respect to which the permit was issued within two (2) years after the date it was issued, the permit lapses.
  - b) Lapsed permits cannot be renewed; however, an application for a new development permit can be submitted.

Authorising resolution passed by the Regional Board on \_\_\_\_\_, 2021.

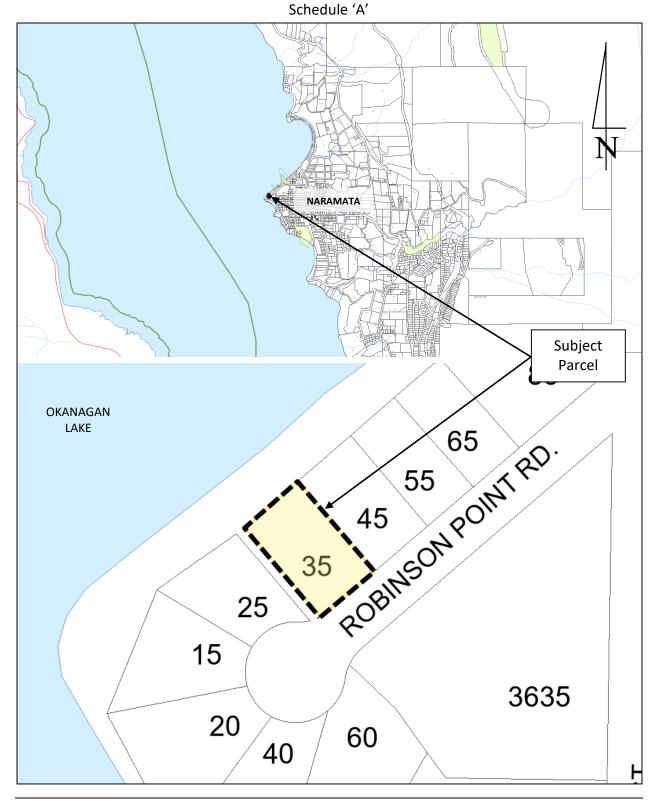
B. Newell, Chief Administrative Officer

101 Martin St, Penticton, BC, V2A-5J9 Tel: 250-492-0237 Email: <u>planning@rdos.bc.ca</u>



#### **Development Variance Permit**

File No. E2021.022-DVP




101 Martin St, Penticton, BC, V2A-5J9 Tel: 250-492-0237 Email: <u>planning@rdos.bc.ca</u>

### **Development Variance Permit**

Schedule 'B' HERE ANEX 200,00 m<sup>2</sup> of AF 26/239,000 <sup>2</sup> IN LINE CONTRACT 35,000  $\sim$ .\_\_\_\_\_ Ö "0— 4 1 (+2) SQ FT.) PROPOSED NEW CANTILEVER Û 24'-0" [7.32m] ġ GARAGE (+20) 540 SQ.FT. (+41 SQ. FT.) and the forest SA (AGL 540,50 °C (14,50 °C) 71m] <u>o</u> N 49° 58.85'  $\sim$ NT RD

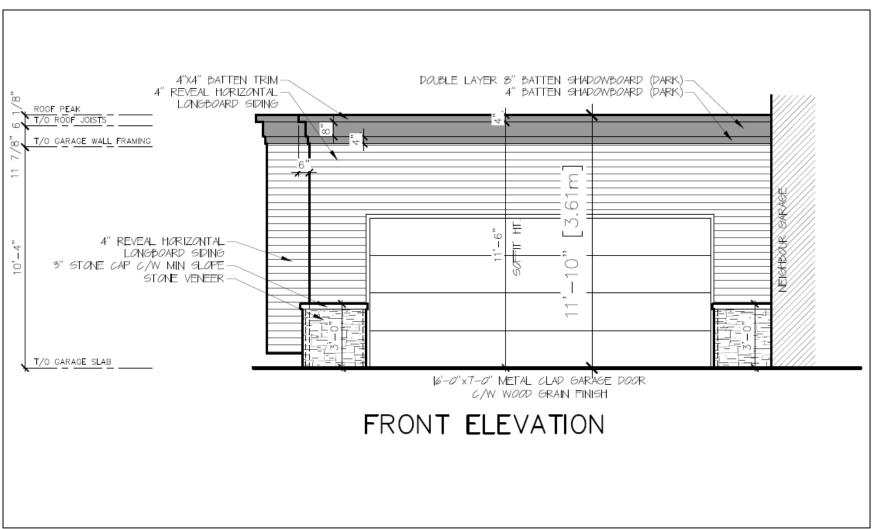






101 Martin St, Penticton, BC, V2A-5J9 Tel: 250-492-0237 Email: planning@rdos.bc.ca

**Development Variance Permit** 



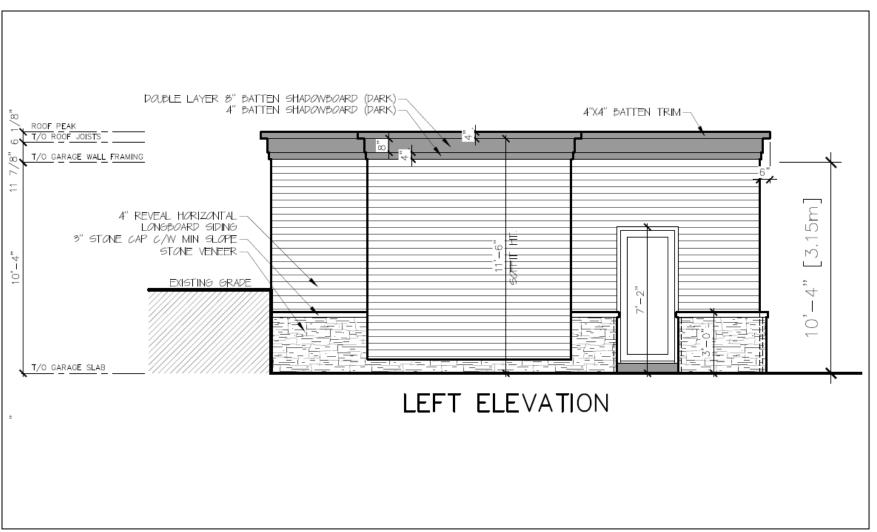
Schedule 'C'

File No. E2021.022-DVP



101 Martin St, Penticton, BC, V2A-5J9 Tel: 250-492-0237 Email: <u>planning@rdos.bc.ca</u>

**Development Variance Permit** 



Schedule 'D'

File No. E2021.022-DVP

